Gated Community District

INVESTIN

Colliers

Saguramo Shankevani

Teaser

Oct, 2021 Prepared by: Colliers

For more info visit: investin.ge

Colliers

Site Analysis Micro Location



The studied land plot is located in Saguramo, Shankevani.

Cadastral Code: 72.06.18.131.025

This is the most attractive asset in Saguramo. Its picturesque view over 360 degrees is what makes it even more special. There is a Saguramo Strict Nature Reserve to the South, its rich ecosystem is represented with floral diversity and forestry. The Northern part of the land overlooks picturesque views of Caucasus Mountains. The road to the land is fully asphalt paved, making the place easily accessible for potential residents. The land plot is not subject for partition.

Subject area has recently been developed as a summer residence, where development process is still going on. Among the future developments - Botanica Saguramo (in Shankevani) is worth mentioning. Currently, property master plan is under approval process.

Site Analysis Strategic Places



Functionally, Saguramo is the busiest area of the surrounding. Here you can find several cellars and hotels, including Savsemora. Hereby, Saguramo embraces memorial houses of a public figure Ilia Chavchavadze and writer Nodar Dumbadze.

The southern part of the plot borders Tbilisi National Park involving numerous tourist attractions and recreational trails. Zedazani Monastery is also in the close proximity to the subject site.

Best Use Summerhouses

Colliers

4

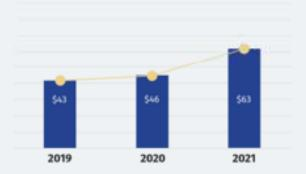


Colliers | 6

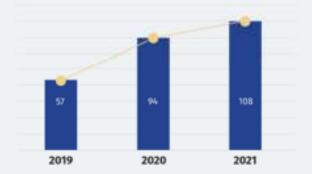
Land plot performance (500-1500sq.m) Market Figures



Weighted average price



Number of transactions



Masterplan Concept Development Vision

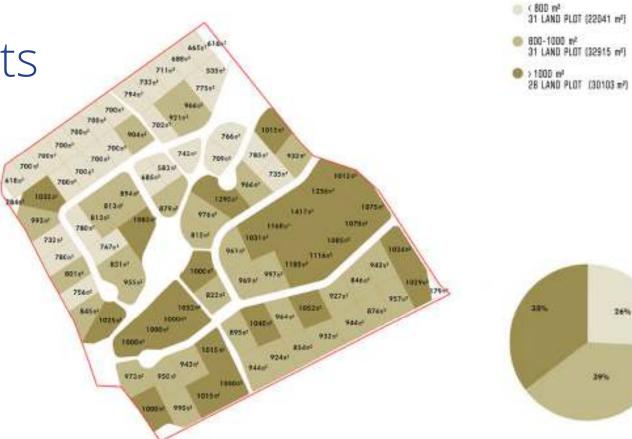


7

Colliers

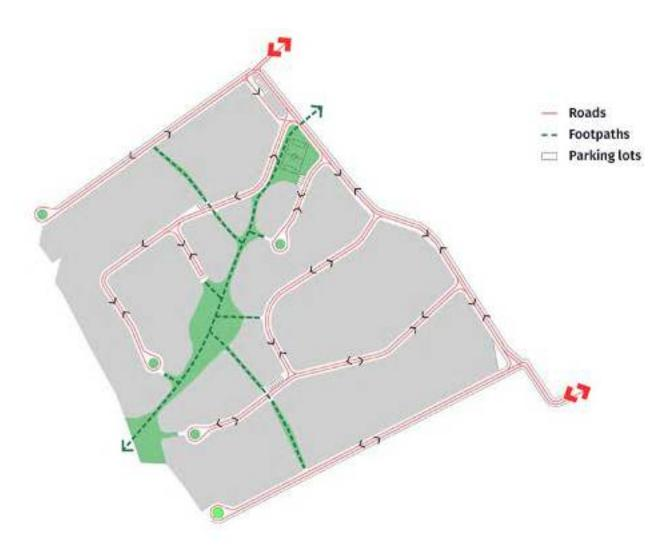


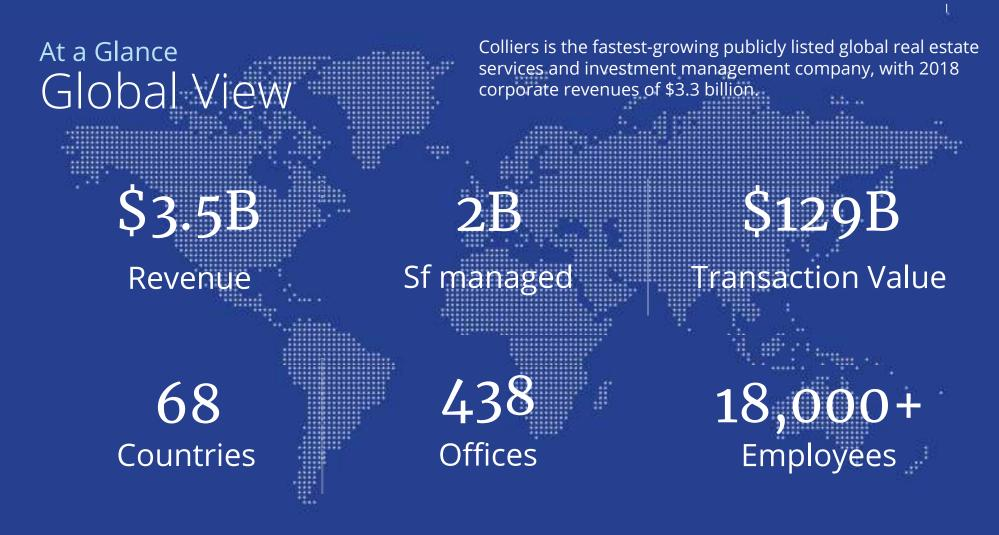
Allocation of Land Plots



Transport Scheme

Development Vision





*Based on 2018 results